



No. 2 'We could possibly get localised fish life F_{ish} and

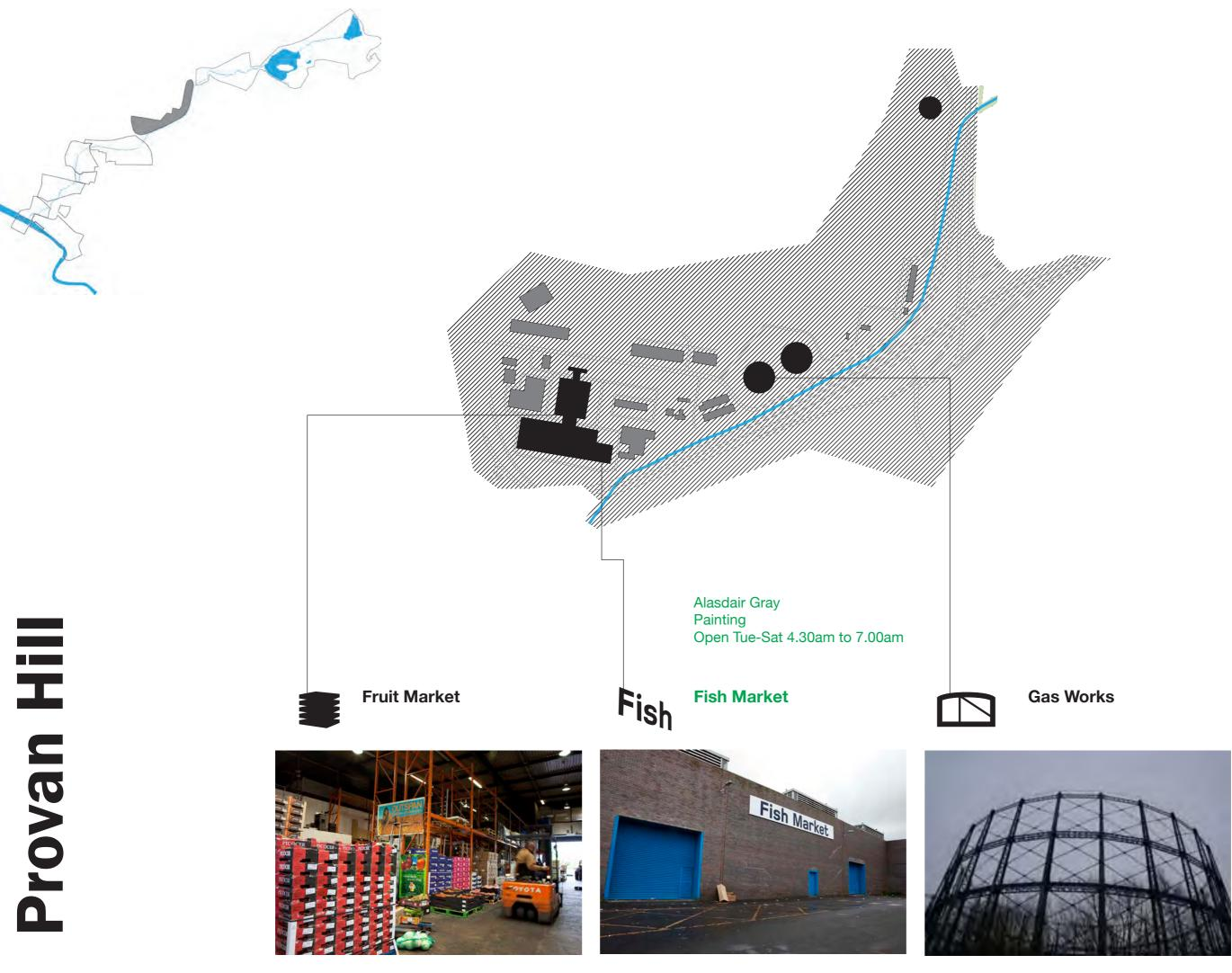
improved bird life. When a body of water has been

heavily modified there will be lesser targets. We will

never achieve the good status of the Water

Framework Directive'. - George Rattray from <u>SEPA 2002</u>







Industrial heritage, Markets, Business Park, Retail, Distribution

No. 3 The approach taken by Amey Highways, responsible

for much of the road network in the UK, including the


M8 motorway that runs across the Molendinar, separating

Blackhill and Blochairn from the old medieval centre. No doubt

in the 1970's, when the motorway was being built,

engineers managing the project took this heritage into consideration. However, when Amey Highways were asked to comment in 2002, they responded as follows: 'We don't have any historical knowledge whatsoever –

five to six years max' - Drummond G. Amey. <u>Highways.</u>





Transport, Division, Community, Culvert



founded a monastery

on the banks of the

Molendinar Burn, three quarters of a mile north of the

ford over the Clyde, on land formerly consecrated by

St. Ninian as a burial ground.

This soon became

the seat of a bishopric, a place of pilgrimage and

1111

hence a settlement. - Glasgow Volume 1: Beginnings to

1830. Manchester University Press. Manchester. (1996).

p. 18.



Cathedral/Necropolis





Necropolis

Sarah Strang Video Art Deer Place Exhibiting Sept 16



Faith, Birth, Life, Death, Light, Employment, Industry



No. 5 Robert Luke, Luke family an old Glasgow

family (goldsmiths for generations and owned land


in Claythorn.) He was an active man, and besides

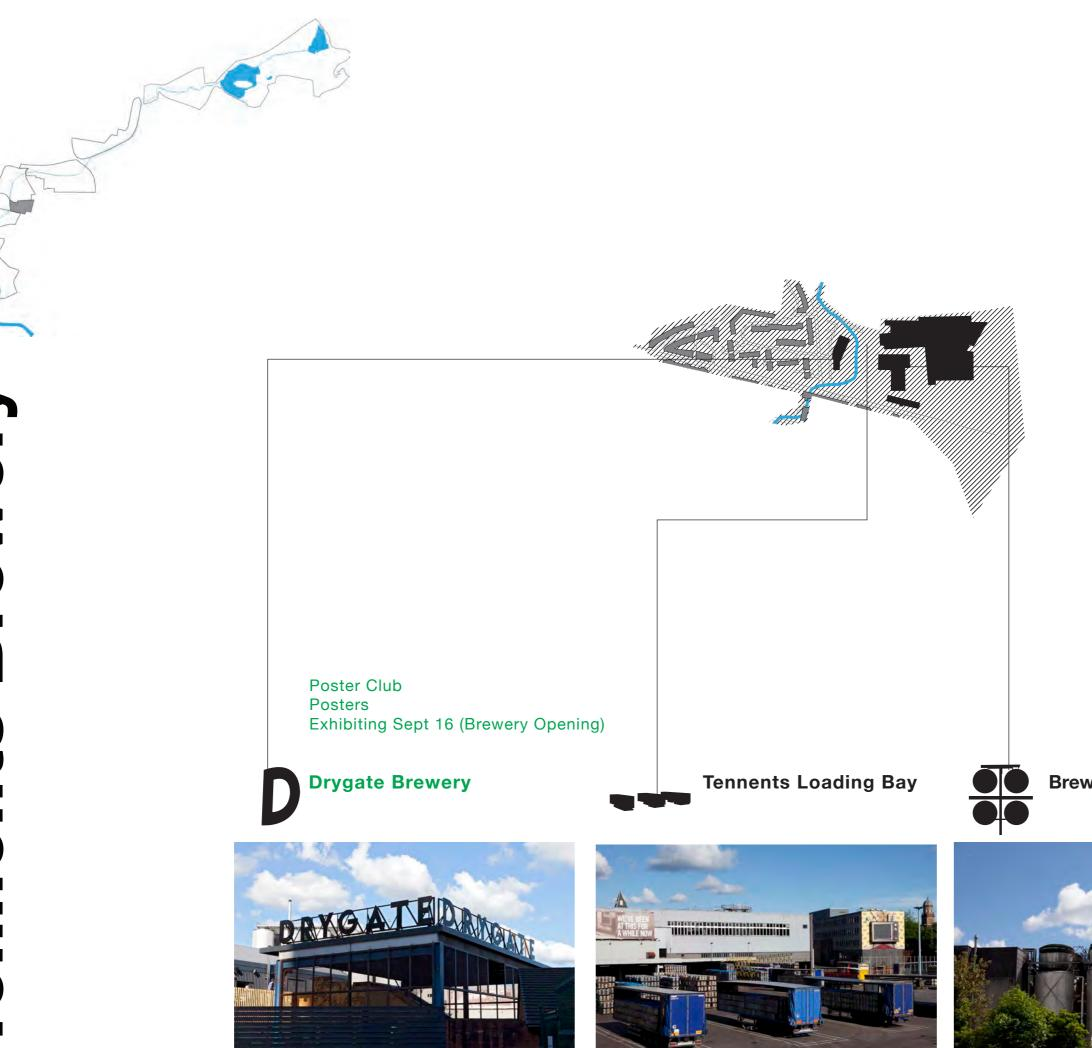
being a goldsmith he owned a brewery, 🚺 situated

on the Molendinar in the Gallowgate known as

"Lukes Bewarie" which in 1736 was the only

brewery in Glasgow. - The Regality Club, pp 61





Tennents Brewery

Brewery Tanks



Distribution, Community, Recreation, Celebration, Industry

No. 6 Today according to Scottish Water over 95% of the

Molendinar Burn has been culverted. The ancient

stream can only be glimpsed in a couple of select

places along its course. There appears to be a

clear relationship between this lack of visibility and

corresponding levels of awareness about the burn's

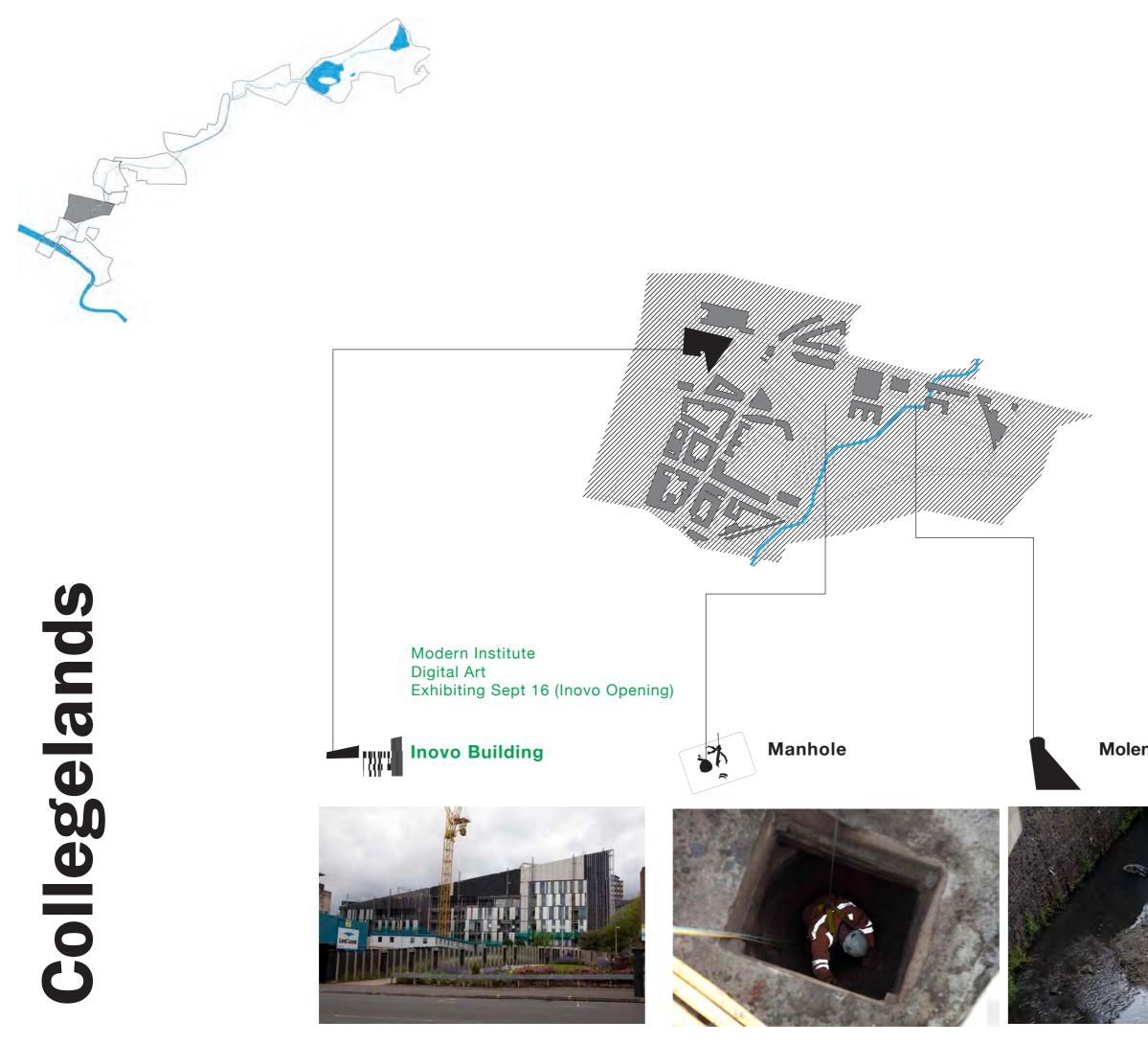
history. - Paper No 4 - The Strategic Response to Glasgow

East End Flooding. David Wilson (Scottish Water) &

Martin Spiers (Montgomery Watson Harza),

19 June 2003.





Molendinar Burn



Renewables, Research, Education, Arrival, Departure Transportantion, Future

No. 7 'A great city is not the haunt wherein we can

hope to find the wimpling burns of which

poets, and artists, and wayfarers fondly

dream. The arctic eye of commerce

askance at the humbler waterways of nature,


and as the octopus of industry advances over


the verdant countryside she absorbs and then

hides them from human ken' - Brotchie T.

Glasgow Rivers and Streams – Their Legend

and Lore (1914) p. 139.





Barrowlands

Music, Entertainment, Creativity, Commerce, Retail, Bargain, Local , Community

No. 8 'Nature not only has psychosocial value in the city

context, it also improves the local microclimate,

relieves environmental pressures on the city region and


provides mental relief and contrast for urban dwellers.

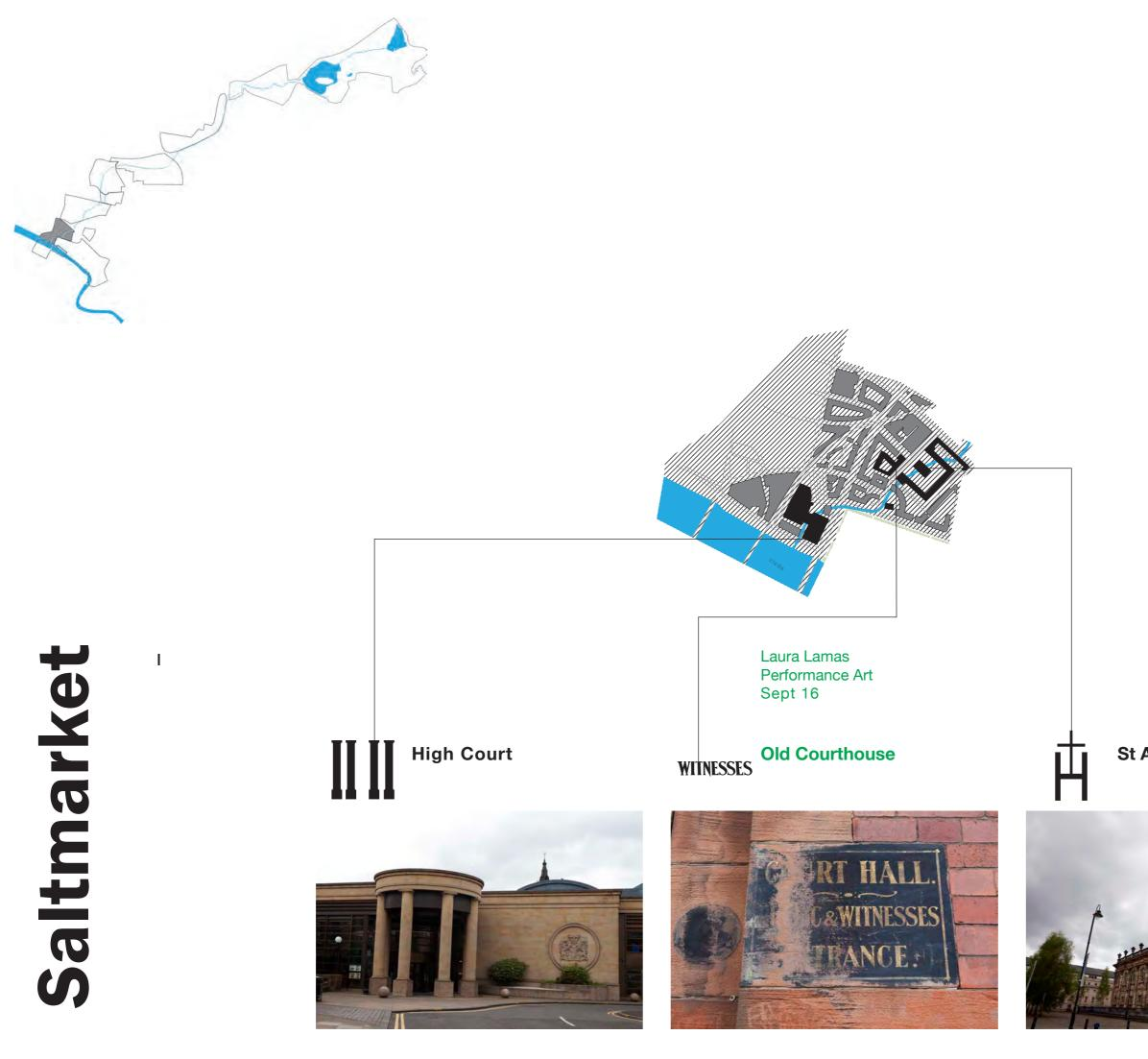
Nature and landscape in the city are hence important

for improving the quality of life in urban areas and for

making those areas more sustainable in every sense of the word – ecologically, socially and economically' - Thomas R. <u>Sustainable Urban Design.</u> Span Press.

(2003) Chapter 4





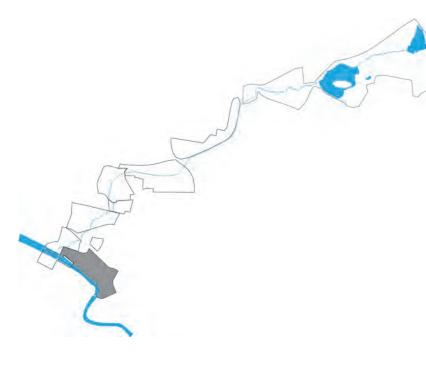
St Andrews in the Square



Faith, Industry, Residential, Commercial, Legal

No. 9 The word 'Glasgow' translated from Gaelic (Glaschu) literally means 'dear green place'. The physical impact of human development within the city boundary has been such that this name has a certain degree of irony attached. Glasgow, though, has reason to be proud of its green heritage, boasting the world's first public green - Glasgow Green, as well as an array of Victorian parks north and south of the Clyde. Of course, Glasgow was settled by St. Kentigern 'because of the placid beauty which he found.' - Brotchie T. Glasgow Rivers and Streams - Their Legend and Lore (1914), published by James Maclehouse & Sons. p. 139.



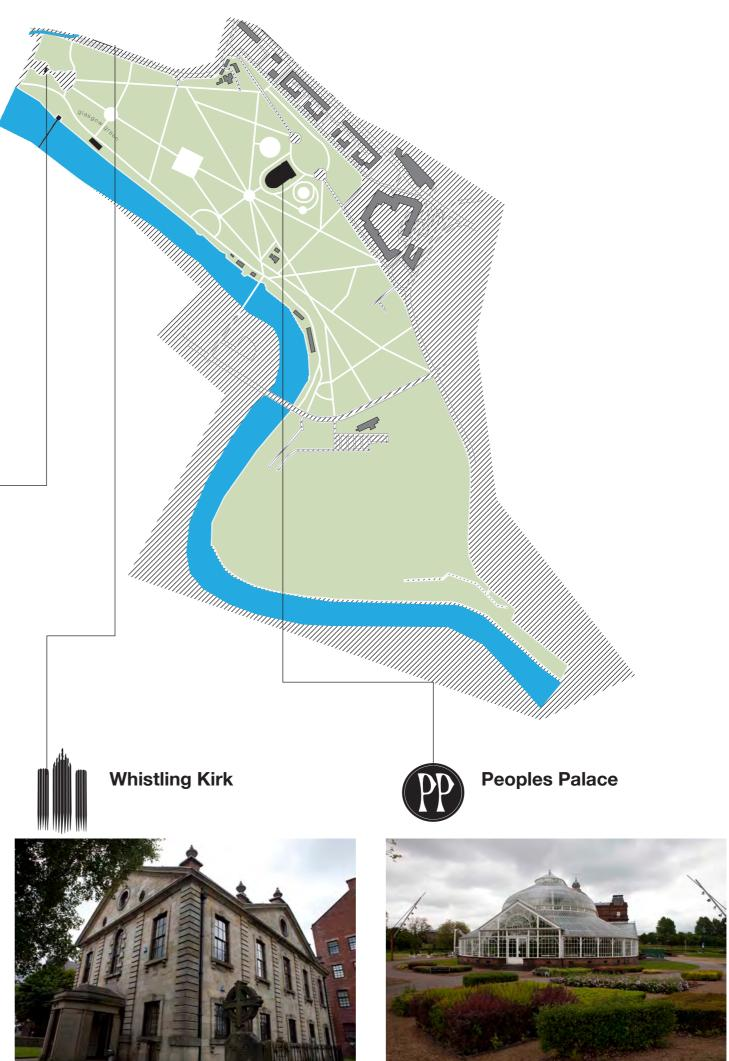


Glasgow Green

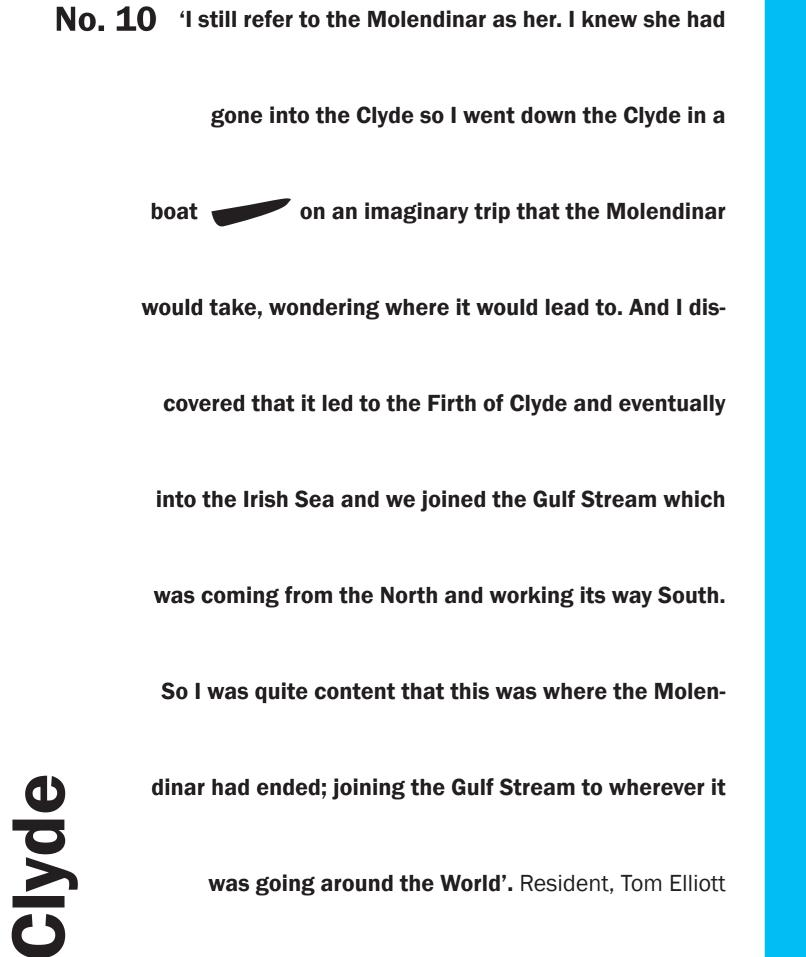



McLennan Arch

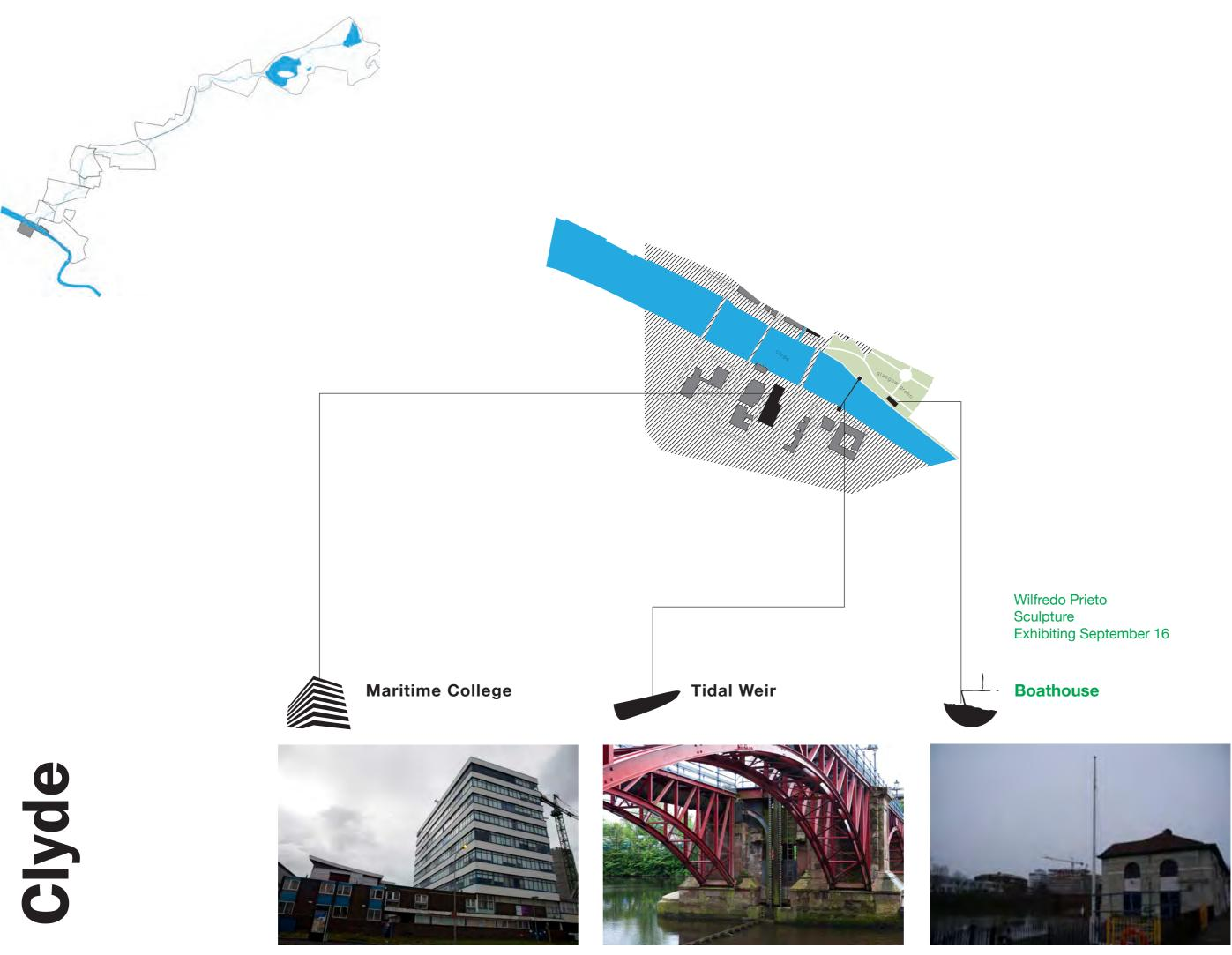












Regeneration, Post-Industrial, Rowing, Crossing Point

'Do you think children now would know what the **Molendinar is?**

'No, they wouldn't have a clue'

ADVISORY PANEL

Iain Carson, Director, Carson & Partners, Glasgow and London

Dolan Cummings, Writer and Associate Fellow of the

Institute of Ideas in London

John Gilligan, Managing Director, Head of CSR, Tennents

Prof. Gerry Gramms, Director, The Festival of Architecture 2016

Tiffany Jenkins, Cultural Sociologist and Writer

Toby Webster, Director Modern Institute, Glasgow

Paul Stallan, Director Stallan and Brand, Glasgow

Sarah Strang, Artist

Photography by Daniela Sbrisny